EPOS: European Plate Observing System

Keith G Jeffery Keith G Jeffery Consultants Faringdon, UK Email: keith.jeffery@keithgjefferyconsultants.co.uk

> Kuvvet Atakan Department of Earth Science University of Bergen Bergen, Norway Email: kuvvet.atakan@uib.no

Daniele Bailo EPOS Office INGV Rome, Italy Email: daniele.bailo@ingv.it

Matt Harrison Director Informatics British Geological Survey Keyworth, UK Email: mharr@bgs.ac.uk

Abstract—The European plate observing system (EPOS) addresses the problem of homogeneous access to heterogeneous digital assets in geoscience of the European tectonic plate. Such access opens new research opportunities. Previous attempts have been limited in scope and required much human intervention. EPOS adopts an advanced Information and Communication Technologies (ICT) architecture driven by a catalog of rich metadata. The architecture together with challenges and solutions adopted are presented.

Keywords - geoscience; information; metadata; CERIF; distributed databases; research infrastructures

I. INTRODUCTION

First, we introduce the challenges facing the EPOS project and cover briefly previous relevant work.

A. Overview

Information pertaining to geoscience in Europe is heterogeneous in language, structure, semantics, granularity, content precision and accuracy, method of collection and more. However, there is an increasing demand for access to and utilisation of this information for decision-making in industry and government policy. EPOS is providing a mechanism for homogeneous access to - and utilisation of this heterogeneity.

EPOS may be considered a journey. During EPOS Preparatory Project (EPOS-PP) domain communities discovered their commonality and differences and – particularly - their digital assets offered as Thematic Core Services (TCSs). These were documented in a database which demonstrated clearly (a) that considerable assets existed (more than 400); (b) that the organisations (covering more than 250 research infrastructures (RIs)) owning the digital assets were willing to make them available (sometimes subject to conditions); (c) that there was overlap of assets between some communities; (d) that multidisciplinary geoscience could be achieved by providing appropriate interoperation mechanisms to make the assets available to all. The task of EPOS Implementation Project (EPOS-IP) is to build a geoscience environment (including governance, legal, financial, training and social aspects as well as technical ICT contributions) for the community. This Version 1.0 of the EPOS platform will then be maintained and extended by the EPOS ERIC European Research Infrastructure Consortium (EPOS-ERIC), the legal body set up by the supporting Member States providing greater sustainability for maintenance, coordination and access into the future.

There are currently 10 different TCS communities (with an additional one pending approval) with distinct and variable but complementary coverage over the entire spectrum of solid Earth sciences. While some of the TCSs are discipline specific such as seismology, geodesy, geomagnetism, geology, others are more cross-disciplinary in their origin such as near-fault observatories, volcano observations, satellite observations of geohazards, anthropogenic hazards, multi-scale laboratories and geo-energy test-beds for lowcarbon energy. TCSs have variable histories of developments where some have longer history (>100 years) and hence more mature than the others. They have established their own distinct ways of working, data and software specifications. They have local domain-specific standards (although some are International or European) and constraints especially relating to their interoperation with other International organisations in their specific domain. A real issue is the harmonisation of the descriptions of the TCSs' assets as metadata both in syntax (structure) and semantics (meaning of terms used). The intention is to assist interoperation of the TCSs assets within and between communities by means of the Integrated Core Services

(ICS) which forms the entry-point to EPOS and the view over the EPOS assets made available within the TCSs.

The key requirements are as follows:

- 1. Minimal interference with existing communities' operations and developments including IT;
- 2. Easy-to-use user interface;
- 3. Access to assets through a metadata catalog: initially datasets but progressively also services, workflows, software modules; computational facilities, instruments/sensors all with associated organisational information including experts and service managers;
- 4. Progressive assistance in composing workflows of services, software and data to deploy on e-Infrastructures to achieve research infrastructure user objectives.

B. Interoperability Challenge

EPOS comprises 10 communities of users characterised by domain of interest (TCSs) which supply the metadata describing the assets to the ICS. These communities have varying levels of expertise in the use of ICT for their scientific domain. The processing techniques used vary from domain to domain. With differing domains, the data models used for data collection and processing, and the metadata associated with that data, vary greatly. Across many domains geo-coordinates (including both space and time) are common, but not necessarily using the same coordinate system. Similarly there are multiple metadata standards used.

The software used for processing in each community is different, although there is some commonality where several communities use satellite imagery. The data processing – from validating raw data, summarising, analytics, simulation and visualisation – varies from community to community. The more advanced communities have sophisticated workflows integrating data and processing with advanced computing facilities addressing key scientific challenges with big-data analyses and modelling.

Most of the domains have organised computing and observational (sensor-networks) infrastructure for their purposes at institutional, national and trans-European levels. However, additionally it may be necessary to utilise supercomputing facilities which require procurement or agreements for use as well as mechanisms to deploy the processing workflow. Progressively, EPOS is working more closely with European Open Science Cloud (EOSC) to provide such facilities, although the EPOS architecture is designed to be independent of e-Infrastructure.

e-Is (e-Infrastructures) continue to provide a level of services common to – and used by - many Research Infrastructures (RIs) and other research environments. The major e-Infrastructures of relevance to EPOS-IP are:

- 1. GEANT: the academic network in Europe which brings together the national computational networks [1];
- 2. EGI: a foundation and organisation providing infrastructure computing and data facilities for research [2];
- 3. EUDAT an EC-funded project to provide infrastructure services for datasets including curation, discovery [3];
- 4. PRACE: a network providing resources on supercomputers throughout Europe [4]
- EOSC: the European Open Science Cloud which aims to provide infrastructure services for research with the first pilot project starting in January 2017
 [5] and subsequently the EOSC-Hub which is soliciting services;
- 6. OpenAIRE: an EC-funded project to provide metadata to access research publications and started recently related datasets [6];

Participant organisations in EPOS have been involved to a greater or lesser extent in all of these activities. In particular EPOS TCSs (with support from the ICS team) have been conducting pilot projects with EGI, PRACE and EUDAT and EPOS is involved in the EOSC pilot.

The level of expertise in both the science and the use of IT varies from community to community. There has been quite some education effort from the central IT team towards the domain communities to explain current computing techniques – especially for cross-domain interoperability which previously had not been a consideration.

C. Previous Work

EPOS provides an original approach to the provision of homogeneous access over heterogeneous digital assets. Previous work has been within a limited domain (where standards for assets and their metadata may be consensual thus reducing heterogeneity) and involving much manual intervention with associated costs and potential errors. An early attempt for geoscience information was Filematch [7] which exhibited those problems. NASA has a Common Metadata Repository (CMM). In 2013 NASA decided it could not persuade every data provider to use ISO19115 so developed the Unified Metadata Model (UMM) [8] to and from which other metadata standards are converted. This follows the approach used in EPOS already and provides some assurance of the direction being taken. The Open Geoscience Consortium (OGC) has produced a series of standards. GeoNetwork [9] has established a suite of software based around the OGC ISO19115 metadata standard; however, despite its open nature this software 'locks in' the developer to a particular way of processing and does not assist in the composition and deployment of workflows and the metadata is insufficiently rich for

automated processing. Some major projects run parallel to EPOS: EarthCube [10] is a collection of projects providing designs and tools for geoscience including interoperability in USA which investigated the brokering approach encountering the 'explosion problem' of many bilateral brokers and is now following a metadata-driven brokering mechanism like that used in EPOS; Auscope [11] is a set of related programmes in Australia with one (AuScope GRID) providing access to assets and using ISO19115 as the metadata standard with the deficiencies mentioned above; GEOSS [12] is developing interoperation through a system or systems approach which naturally requires many bilateral interfaces to be maintained with consequent difficulties and maintenance costs as systems evolve.

Thus, the EPOS solution overcomes the major problems associated with previous or parallel work namely: many-tomany interfaces between software brokers or systems and insufficiently rich metadata for automation while enabling interoperability across multiple asset sources.

The rest of the paper is organized as follows: Section II describes the architecture, Section III discusses the importance of metadata and Section IV gives the current state and outlook.

II. ARCHITECTURE

The ICT architecture of EPOS is designed to facilitate the research community and others in discovering and utilizing through the ICS the assets provided by the TCS communities.

A. Introduction

In order to provide end-users with homogeneous access to services and multidisciplinary data collected by monitoring infrastructures and experimental facilities (and to software, processing and visualization tools as well) a complex scalable and reliable architecture is required. A snapshot of the architecture is outlined in Figure 1. It includes three main layers:

Integrated Core Services – ICS, the e-Infrastructure designed and run by EPOS; this is the place where the integration of data and services provided by the TCS, Community Layer occurs. Integrated Core Services are characterized by a Central Hub (ICS-C), whose main goal is to host the metadata catalog and orchestrates external resources (e.g., HPC), and the Distributed Services (ICS-D), whose goal is to provide resources (e.g., computational, visualisation).

Thematic Core Services -TCS made up of pan European e-Infrastructures which disseminate data and services of a single discipline (e.g., seismology with ORFEUS/EIDA)

National Research Infrastructures - NRI, made up of RIs providing data and services,

Starting from the latter, NRI represent the wealth of assets provided by national or regional institutions or consortia, and are referred to as DDSS, i.e., Data, Data-products, Software and Services. The asset descriptions are collected first as DDSS in the DDSS master table which also records the state of maturity and management parameters. They are subsequently harvested as metadata for population of the EPOS ICS-C catalog.

TCSs enable the integration of data and services from specific scientific communities. The architecture of the services provided by the individual communities is not prescribed, what is required is that the

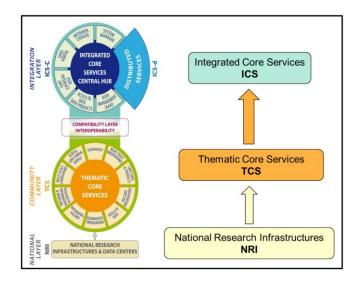


Figure 1. EPOS Architecture

metadata describing the data and services available is in a form that can be consumed by the ICS, allowing the ICS to integrate with those services and data (Figure 1).

B. ICS

The EPOS-ICS provides the entrypoint to the EPOS environment. The ICS consists of of the ICS-C and distributed computational resources including also processing and visualisation services (ICS-D) of which a specialization is Computational Earth Science (CES). ICS-C provides a catalog of, and access to, the assets of the TCSs. It also provides access to e-Infrastructures (e-Is) as ICS-Ds upon which (parts of) workflows are deployed (other parts may be deployed within the computing capabilities of RIs within EPOS). EPOS has been involved in projects with e-Is to gain joint understanding of the interfaces and capabilities ready for deployment from ICS-C. EPOS has also been involved in the VRE4EIC project [13] (and cooperating with EVER-EST [14]) to ensure convergent evolution of the EPOS ICS-C user interface and APIs for programmatic access with the developing Virtual Research Environments (VREs). EPOS partners are also participating in is the recently approved ENVRIFAIR project which will assist in building linkages between EPOS ICS-C and European Open Science Cloud (EOSC) (Fig. 2).

The linkage between ICS-C on the one hand and the e-Is and TCS local computing resources and assets on the other as ICS-Ds will be constructed in the ICS-C and managed in the deployment phase. The workflow for the deployment (which may be a simple file download or a complex set of services including analytics and visualisation) will be generated within the ICS-C by interaction with the users. The workflow will be checked by the end-user before deployment. However, the detailed content/capability of the

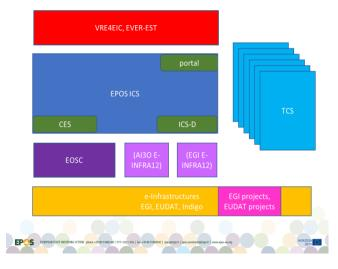


Figure 2. EPOS Positioning

assets might not be known, e.g., the dataset may not contain the relevant information despite its metadata description or the software may not execute as the user expects despite the metadata description. The execution of the deployment is monitored and execution information is returned to the enduser. The workflow may be deployed in one of two ways: (a) directly with no user interaction during execution of the deployment; (b) step-by-step with user interaction (so-called computational steering) between each step. Deployments of type (a) will have better optimisation (for performance) and security but could possibly execute a workflow the components of which do not behave as the user expects. Deployments of type (b) lack optimisation but allow the user to stop the workflow deployment at any step, examine the results and - if not as expected - reorganise the workflow (by changing components) to meet more closely the requirement.

The ICS represents the infrastructure consisting of services that will allow access to multidisciplinary resources provided by the TCS. These will include data and data products as well as synthetic data from simulations, processing, and visualization tools.

C. ICS-C

The ICS-C consists of multiple logical areas of functionality, these include the Graphic User Interface (GUI), web-API, metadata catalogue, user management etc. A micro-service architecture has been adopted of the ICS-C, where each (micro) services is atomic and dedicated to a specific class of tasks. The ICS-C is where the integration of other services from ICS-D and TCS takes place. The architectural constraints for the ICS-D are elaborated as a metadata model within the ICS-C CERIF (Common European Research Information Format) [15] catalog and are being implemented.

The ICS-C System is the main system that manages the integration of DDSS from the communities. On top of such system, a Graphic User Interface (GUI) enable the user to search, discover, integrate data in a user-friendly way.

The EPOS ICS-C system architecture (Fig. 3) was designed and developed with the aim of integrating data and services provided by TCS. In order to a) enable the system to run in a distributed environment, b) guarantee up-to-date technological upgrades by adopting a software-independent approach, c) proper scaling of specific system functionalities, the chosen architecture followed a microservices paradigm.

The Microservices architecture approach envisages small atomic services dedicated to the execution of a specific class of tasks, which have high reliability [16], [17]. Such architecture replaces the monolith with a distributed system of lightweight, narrowly focused, independent services. In order to implement the microservices paradigm, Docker Containers technology was used. It enables complete isolation of independent software applications running in a shared environment. In particular, each microservice is developed in Java language and performs a simple task, as atomic as possible. The communication between microservices is done via messages received and sent on a queueing system, in this case RabbitMQ. As a result, a chain of microservices processes the requests.

The current architecture includes AAAI. This has been implemented using UNITY [18] and has involved close cooperation with CYFRONET. However, in May 2018 an integrated authentication system for academic communities was announced and this has now been adopted. Authorisation is more complex and depends on rules agreed with the TCS (within the context of the financial, legal and governance traversal workpackages of EPOS-IP) for each of their assets and included further metadata elements into the CERIF catalog to control such authorisation. AAAI will be continuously evolved and updated to ensure appropriate security, privacy and governance. Related to this, the GUI now provides a user notification pointing to a legal disclaimer for the EPOS system.

A major requirement of the system, after asset discovery, is the construction of workflows that can be used to access / process data. This has implications for the entire software stack; visually designing the workflows, managing and persisting inputs and outputs, scheduling and execution of processes, access to metadata, access to data and service

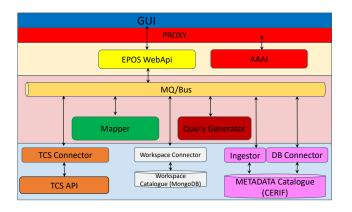


Figure 3. ICS-C Architecture

from the TCS. The topic as whole required significant analysis of requirements and available technologies. Working in cooperation with the VRE4EIC project we have the basic components for (a) a general workflow manager interface; (b) interfaces to specific workflow managers such as Taverna [17].

Beyond simple map visualisations that consume web map services the ICS-C user interface may be required to support additional types of visualisation. This set of supported visualisation types and associated data formats needs confirmation as it will not be practical to support all formats of data for all types of visualisation.

D. ICS-D

The distributed services offered by the ICS-D facet of the architecture ties-in with the workflow management, as the distributed services in question beyond just being discoverable are likely candidate for inclusion in processing A specification of the metadata elements workflows. required for ICS-D has been produced and forms part of the architecture. ICS-D will appear to the workflow, or to the end-user, as a service accessed through an API. However, the choice of which ICS-D to use and the deployment of a workflow across one or more ICS-Ds requires optimisation middleware. Results from the PaaSage project [18] are relevant and the concurrent MELODIC project [19] offers optimisation including that based on dataset placement and latency. Further refinement of requirements and the architectural interfaces continues.

III. METADATA

Metadata is the key to discover and utilise the heterogeneous assets of EPOS in a homogeneous way thus facilitating cross-domain, interoperable science.

A. Introduction

The metadata catalogue is the key technology that enables the system to manage and orchestrate all resources required to satisfy a user request. By using metadata, the ICS-C can discover data or other digital objects requested by a user, contextualise them (for relevance and quality) access them, send them to a processing facility (or move the code to facility holding the data) depending on the constructed workflow, and perform other tasks. The catalogue contains: (i) technical specification to enable autonomic ICS access to TCS discovery and access services, (ii) metadata associated with the digital object with direct link to it, (iii) information about users, resources, software, and services other than data services (e.g., rock mechanics, geochemical analysis, visualization, processing). The data model used for the catalogue is CERIF

Metadata describing the TCS DDSS are stored using the CERIF data model which differs from most metadata standards in that it (1) separates base entities from linking entities thus providing a fully connected graph structure; (2) using the same syntax, stores the semantics associated with values of attributes both for base entities and (for role of the relationship) for linking entities, which also store the temporal duration of the validity of the linkage. This provides great power and flexibility. CERIF also (as a superset) can interoperate with widely adopted metadata formats such as DC (Dublin Core) [20], DCAT (Data Catalogue Vocabulary) [21], CKAN (Comprehensive Knowledge Archive Framework) [22], INSPIRE (the EC version of ISO 19115 for geospatial data) [23] and others using convertors developed as required to meet the metadata mappings achieved between each of the above standards and CERIF The metadata catalogue also manages the semantics, in order to provide the meaning of the attribute values.

The use of CERIF provides automatically:

- (a) The ability for discovery, contextualization and (re-)use of assets according to the FAIR principles [24]
- (b) A clear separation of base entities (things) from link entities (relationships);
- (c) Formal syntax and declared semantics;
- (d) A semantic layer also with the base/link structure allowing crosswalks between semantic terminology spaces;
- (e) Conversion to/from other common metadata formats;
- (f) Built-in provenance information because of the timestamped role-based links;

(g) Curation facilities because of being able to manage versions, replicates and partitions of digital objects using the base/link structure;

The catalog is constantly evolving with the addition of new assets (such as services, datasets) but also increasingly rich metadata as the TCSs improve their metadata collection to enable more autonomic processing.

B. TCS Metadata

The process of populating the catalog is crucial in the EPOS vision. Indeed, populating the catalog means to make available all the information needed by an end user to perform queries, data integration, visualisation and other functionalities provided by the system.

Greater interaction with TCS communities to ensure that their metadata, data and services are available for harvesting in the appropriate format and to populate the CERIF data model has been achieved and will be continued.

C. ICS Metadata

The EPOS baseline, presents a minimum set of common metadata elements required to operate the ICS taking into consideration the heterogeneity of the many TCSs involved in EPOS. It has been implemented as an application profile using an extension of the DCAT standard, namely the EPOS-DCAT-AP. It is possible to extend this baseline to accommodate extra metadata elements where it is deemed that those metadata elements are critical in describing and delivering the data services for any given community. Indeed, this has happened when the original EPOS-DCAT-AP was found to be inadequate and a new version with richer metadata was designed and implemented.

The metadata to be obtained from the EPOS TCSs as described in the baseline document (and any other agreed elements) will be mapped to the EPOS ICS CERIF catalog. The process of converting metadata acquired from the EPOS TCS to CERIF will be done by in consultation with each TCS as to what metadata they have available and harvesting mechanisms.

The various TCS nodes have APIs or other mechanisms to expose the metadata describing the available DDSS in a TCS specific metadata standard that contains the elements outlined in the EPOS baseline documents better described in the following sections. It also requires ICS APIs (wrappers) to map and store this in the ICS metadata catalogue, CERIF. These APIs and the corresponding ICS convertors collectively form the "interoperability layer" in EPOS, which is the link between the TCSs and the ICS

In order to manage all the information needed to satisfy user requests, all metadata describing the TCS Data, Datasets, Software and Services (DDSS) is stored into the EPOS ICS, internal catalog. Such a catalog, based on the CERIF model, differs from most metadata standards used by various scientific communities in that it is much richer in syntax (structure) and semantics (meaning). For this reason, EPOS ICS has sought to communicate to the TCS communities the core elements of metadata required to facilitate the ICS through the EPOS Metadata Baseline. This baseline can be considered as an intermediate layer that facilitates the conversion from the community metadata standards such as ISO19115/19, DCAT, Dublin Core, INSPIRE etc. describing the DDSS elements and not the index or detailed scientific data (Figure 1Fig. 4).

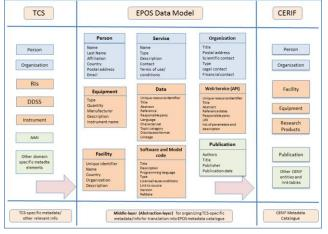


Figure 4 EPOS Metadata Baseline

D. DDSS and Granularity Database

As a part of the requirements and use cases collection (RUC) from the TCSs, a specific list was prepared to include all data, data products, software and services (DDSS). This DDSS Master Table was used as a mechanism to update the RUC information as well as providing a mechanism for accessing more detailed IT technical information for the development of the ICS Central Hub (ICS-C). The DDSS Master Table was also used for extracting the level of maturity of the various DDSS elements in each TCS as well as providing a summary of the status of the TCS preparations for the ICS integration and interoperability. The current version of the DDSS Master Table consists of 363 DDSS elements, where 165 of these already exist and are declared by TCSs to be ready for implementation. The remaining DDSS elements required more time to harmonize the internal standards, prepare an adequate metadata structure and so are available for implementation soon. In total, 21 different harmonization groups (HGs) are established to help organizing the harmonization issues in a structured way. TCSs are preparing individual TCS Roadmaps which will describe the development and implementation plans of the remaining DDSS elements including a time-line and resource allocations. In addition, user feedback groups (UFGs) are being established in order to give constant and structured feedback during the implementation process of the TCS-ICS integration and the development of the ICS.

The DDSS Master Table was constantly being updated as new information from the TCS WPs arrive. The older versions are also kept in the archive for future reference. The DDSS master table is being transformed to the granularity database because of the problems of referential and functional integrity using a spreadsheet; relational technology provides appropriate constraints to ensure integrity.

The TCS requirements and use cases (RUC) collection process was designed carefully, taking into account the amount and complexity of the information involved in all 10 different TCSs. An increasingly detailed RUC collection process is formulated and explained through dedicated guidelines and interview templates. A roadmap for the ICS-TCS interactions for the RUC collection process was prepared for this purpose and distributed to all TCSs.

In this approach, a five-step procedure is applied involving the following:

- Step 1: First round of RUC collection for mapping the TCS assets;
- Step 2: Second round of RUC collection for identifying TCS priorities;
- Step 3: ICS-TCS Integration Workshop for building a common understanding for metadata
- Step 4: Third round of RUC collection for refined descriptions before implementation;
- Step 5: Implementation of RUC to the CERIF metadata;

Planning for the requirements and use cases (RUC) elicitation process started with the pre-project meeting held during the period July 8-9 2015 at the BGS facilities in Nottingham, UK. The first version of the guidelines level-1 for the ICS-TCS integration was prepared soon after this meeting and was distributed to the TCS leaders and the relevant IT-contacts. A second, more detailed guidelines level-2 was prepared in September 2015 and distributed in the EPOS-IP project kick-off meeting held in Rome, Italy, during the period October 5-7 2015. Prior to the kick-off meeting, a preliminary collection of the RUC was requested from each TCS, which was then presented during the meeting.

In parallel with the guidelines for the ICS-TCS Integration, a dedicated RUC interview template level-1 was prepared to be used during the first site visits to the TCSs. The site visits were conducted during the time period between November 2015 and March 2016. All four steps are now completed, whereas step 5 with metadata implementation has started in January 2017 and is ongoing. Work is almost complete in converting the DDSS tables (in Excel) to the granularity database using Postgres. This will (a) facilitate finding particular DDSS elements, eliminating duplicates and checking the progress of getting DDSS elements into metadata format; (b) actually harvesting to the metadata catalog.

IV. CONCLUSION

Currently 103 distinct services from the domain communities are represented by CERIF metadata in the EPOS ICS-C catalog. These services, described by the metadata, can be discovered, contextualised and utilised individually or composed into workflows and hence become interoperable. A GUI (Graphical User Interface) provides the user view onto the catalog, and it also provides a workspace to collect the metadata of the assets selected for use (Fig. 5). From the workspace a workflow may be constructed and deployed.



Figure 5. EPOS-ICS graphical user interface.

Future plans include:

- (a) Harvesting of metadata describing more assets: not only services but also datasets, software, workflows, equipment;
- (b) Improving the GUI to allow workflow deployment with 'fire and forget' technology or single-step with user checking and adjustment at each step;
- (c) Completion of the software to permit trans-national access to laboratory and sensor equipment;
- (d) Improved AAAI (Authentication, authorisation, accounting infrastructure) to give the domain communities finer control over utilisation of their assets;
- (e) The inclusion of virtual laboratory-type interfaces (virtual research environments) allowing users access and connectivity including open-source frameworks such as Jupyter notebooks [25] which are increasingly being used in some scientific communities.

The architecture outlined and demonstrated (in successive prototypes) in EPOS-IP has found favour (not without some criticism of course – leading to agile improvements) from

the user community. Furthermore, the prototype system has passed Technological Readiness Assessment procedures within the governance of the EPOS-IP project. Currently the ICS is undergoing validation tests. The architecture meets the requirements, it is state of the art and has a further development plan.

REFERENCES

[1] GEANT: http://www.geant.org/ (Accessed on December 14, 2018)

[2] EGI: https://www.egi.eu/ (Accessed on December 14, 2018)

[3] EUDAT: https://eudat.eu/ (Accessed on December 14, 2018)

[4] PRACE: http://www.prace-ri.eu/ (Accessed on December 14, 2018)

[5] EOSC pilot: https://eoscpilot.eu/ (Accessed on December 14, 2018)

[6] OpenAIRE: https://www.openaire.eu/ (Accessed on December 14, 2018)

[7] P G Sutterlin, K G Jeffery, E M Gill: 'Filematch: A Format for the Interchange of Computer-Based Files of Structured Data' Computers and Geosciences 3(1977) 429-468.

[8] UMM: https://earthdata.nasa.gov/about/science-system-description/eosdis-components/common-metadata-

repository/unified-metadata-model-umm (Accessed on December 14, 2018)[9] GeoNetwork https://geonetworkopensource.org/ (Accessed on December 14, 2018)

[10] EarthCube: https://www.earthcube.org/ (Accessed on December 14, 2018)

[11] AuScope: http://www.auscope.org.au/ (Accessed on December 14, 2018)

[12] GEOSS: https://www.earthobservations.org/geoss.php (Accessed on December 14, 2018)

[13] VRE4EIC: https://www.vre4eic.eu/ (Accessed on December 14, 2018)

[14] EVEREST: https://ever-est.eu/ (Accessed on December 14, 2018)

[13] CERIF: https://www.eurocris.org/cerif/main-features-cerif (Accessed on December 14, 2018)

[14] Newman, Sam. "Building Microservices", O'Reilly Media, Inc., 2015

[15] International Journal of Open Information Technologies ISSN: 2307-8162

[16] UNITY: http://www.unity-idm.eu (Accessed on December 14, 2018)

[17] Taverna: https://taverna.incubator.apache.org/ (Accessed on December 14, 2018)

[18] PaaSage: https://paasage.ercim.eu/ (Accessed on December 14, 2018)

^[19] MELODIC: melodic.cloud/ (Accessed on December 14, 2018)

[20] DC: http://dublincore.org/documents/dces/ (Accessed on December 14, 2018)

[21] DCAT: https://www.w3.org/TR/vocab-dcat/ (Accessed on December 14, 2018)

[22] CKAN: https://ckan.org/ (Accessed on December 14, 2018)

[23] INSPIRE: https://inspire.ec.europa.eu/ (Accessed on December 14, 2018)

ACKNOWLEDGMENT

The authors acknowledge the work of the whole ICT team in EPOS reported here and the funding of the European Commission H2020 program (Grant agreement 676564) and National Funding Councils that have made this work possible

^[24] FAIR:

https://www.force11.org/grohttps://ckan.org/up/fairgroup/fairpri nciples (Accessed on December 14, 2018) [25] Jupyter: https://jupyter.org/