# Advanced Association Processing and Computation Facilities for Geoscientific and Archaeological Knowledge Resources Components

Claus-Peter Rückemann Westfälische Wilhelms-Universität Münster (WWU), Leibniz Universität Hannover, North-German Supercomputing Alliance (HLRN), Germany Email: ruckema@uni-muenster.de

Abstract-Creating sustainable multi-disciplinary knowledge resources and enabling advanced features for processing of associations is one of the major goals of long-term knowledge development and discovery. This paper presents the main results from the development of resources allowing the use of advanced association processing and computation facilities. With the support from such resources, the paper also presents respective association processing results on exploiting the geoscientific and archaeological knowledge resources components. The practical application scenario is based on content from a natural sciences and archaeology research and studies campaign at the ancient city of Kameiros, Greece. The created resources are providing content, structures, and features for exploiting computation facilities, especially a multitude of reference types. The focus is to support knowledge resources with a set of features, which allow to extend and exploit long-term content discovery and gain new insights.

Keywords-Knowledge Discovery; Association Processing; Scientific Knowledge Resources; Universal Decimal Classification; Advanced Computing.

#### I. INTRODUCTION

This paper presents the research conducted for creating knowledge resources and developing application components for supporting and providing advanced integrated systems for geoscientific, multi-disciplinary, and multi-lingual application scenarios. Existing data collections, unstructured and structured, combine a number of insufficient features and drawbacks, missing long-term aspects, support for multidisciplinary conceptual knowledge, for classification, and for advanced and fuzzy methods like associations.

The purpose of the developed resources and components is to provide advanced knowledge object features, especially association processing features and computation in context with long-term multi-disciplinary and multi-lingual knowledge documentation and discovery. The new resources and application developments presented here are based on selected frameworks and resources, which have been created over the last two decades. The knowledge resources and Collaboration house framework [1] allowed for the implementation of multidisciplinary, long-term knowledge resources and application components, for dynamical use as well as for complex and high end computation. The resulting components are used for universal and consistent documentation of knowledge and scientific research, and for consequent long-term purposes. These components are created using a universal classification [2], a flexible and portable all-purpose programming environment [3], and appropriate international standards [4].

In this case, for advanced association processing, new workflows had to be created and dynamically integrated into the framework components. Such implementation is possible if on the one hand the components' workflows allow a flexible integration of workflows, e.g., via scripting and compiled sources and on the other hand that structured knowledge resources can be extended for allowing a multitude of references types. The combination allows to create associations by making use of the available structures, processing, and computation facilities. For these purposes the object and media knowledge resources and the framework components were basically extended to support a data-centric approach.

This paper is organised as follows. Section II presents the state of the resources and frameworks. Sections III and IV introduce the new integration of workflows and reference types of the knowledge resources. Sections V and VI discuss the creation and processing of associations and how computational facilities can be exploited. Sections VII presents a geosciences and archaeology case study and implementation. Sections VIII and IX give an evaluation, present the main results and summarise the lessons learned, conclusions and future work.

# II. STATE OF RESOURCES AND FRAMEWORKS

The resources and implementations are based on three major components: An architecture framework, long-term, multidisciplinary knowledge resources, and a mostly widely used universal classification framework. The architecture implemented for an economical long-term strategy is data-centric and based on development blocks. Figure 1 shows the three main columns: Application resources, knowledge resources, and originary resources. The central block in the "Collaboration house" framework architecture [5], is represented by the knowledge resources, scientific resources, object collections, containers, databases, and documentation (e.g., LX [6], collections, containers). These resources provide multi-disciplinary content, context, and references, including structured and unstructured data, factual and conceptual knowledge.

The resources also refer to originary resources and sources (e.g., textual data, media data, photos, scientific data, literature). The knowledge resources are used as a universal component for compute and storage workflows. This feature can also be applied for supporting dynamical and ontology-based multi-agent, e.g., for production management as with

the implementation supported by the European Framework Programme 7 (FP7) [7]. Application resources and components (Active Source, Active Map, local applications) are implementations for analysing, utilising, and processing data and making the information and knowledge accessible. The related information, all data, and algorithm objects presented are copyright the author of this paper, LX Foundation Scientific Resources [6], all rights reserved. The structure and the classification references based on the LX resources and UDC, especially mentioning the well structured editions [2] and the multi-lingual features [8], are essential means for the processing workflows and evaluation of the knowledge objects and containers. Both provide strong multi-disciplinary and multi-lingual support.

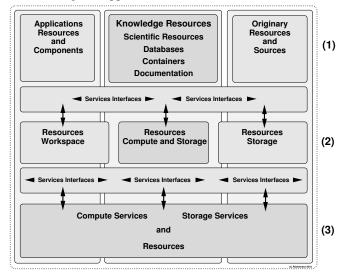


Figure 1. Architecture: The knowledge resources are the central component within the long-term architecture. Three major layers labelled (1), (2), (3).

The three blocks are supported by services' interfaces. The interfaces interact with the physical resources: In the local workspace, in the compute and storage resources where the knowledge resources are situated, and in the storage resources for the originary resources. The layers or 'levels' are labelled (1), (2), and (3) within the architecture. (1) is associated with the disciplines creating and using knowledge resources, application resources, and originary resources, 'realia'. (2) is associated with the tasks and contributions of services providers. (3) is associated with the computer and storage resources provided by resources providers. The framework allows to create any collaboration required for the development and operation of knowledge resources, required services, and High End Computing resources like compute and storage.

# III. INTEGRATION OF WORKFLOWS

The integration of association processing workflows with the workflows for creating arbitrary result matrices is most flexible and efficient and was based on the organisation and object features (Figure 2) in the knowledge resources. Object details and definitions have been discussed with computational views [9]. The illustration shows that object information is gathered from the objects and references in collections and containers. Configurable algorithms like filters and mapping are then used to compute a result matrix. The result matrix is considered "intermediate" because any of such workflows can be used in combination with other workflows, workflow chains or further processing.

- (a) Geoscientific Association Processing Workflow Request: A request for geoscientific knowledge resources is initiated from within a discovery workflow. Such request is created in level (2) within the architecture.
- (b) Geoscientific Knowledge Resources: The respective resources are initialised for the workflow. The knowledge resources are located in level (1).
- (c) Collections and containers: The collections and containers within the resources are provided.
- (d) Association Processing Algorithms and Definitions: The algorithms and definitions for the association processing are called. The processing involves (1), (2), and (3), especially the last two.
- (e) Association Processing Intermediate Result Matrix: An intermediate result matrix is created by the algorithms and definitions. The matrix creation involves (1), (2), and (3), especially (2).
- (f) Geoscientific Association Processing Workflow Reply: Such reply is created in level (2) within the architecture.
   Figure 3 illustrates selected knowledge resources' objects, focussing on references in collections and containers.

#### IV. IMPLEMENTATION OF REFERENCE TYPES

Objects can carry any type of references. Objects can be grouped, e.g., in collections or containers. When larger groups are created then also these groups can carry their references. These references may occur in any combination but in practice these references will be a subset or a complementary set to the objects' references. Objects can be created by manual, automated, and hybrid means. Therefore, any type of references of that kind may exist.

Tables I and II show excerpts of the references, which were added to be used within the knowledge resources for two types of object groups, namely collections and containers.

 TABLE I. GEOSCIENTIFIC KNOWLEDGE RESOURCES' COLLECTION AND

 CONTAINER REFERENCES TYPES USED FOR PROCESSING (EXCERPT).

| References Types          | Group | and Implementation Example |
|---------------------------|-------|----------------------------|
| Classification            | 0 & C | UDC                        |
| Concordance               | 0 & C | UCC                        |
| In-object documentation   | 0 & C | Text                       |
| Factual data              | 0 & C | Text, data                 |
| Georeference              | 0 & C | Geocoordinates             |
| Keyword                   | 0 & C | Text                       |
| See                       | 0 & C | Text                       |
| Reference link            | 0 & C | URL                        |
| Reference media           | 0 & C | Link                       |
| Citation                  | 0 & C | Cite, bib                  |
| Content Factor            | 0 & C | CONTFACT                   |
| Realia                    | 0 & C | Text                       |
| Language                  | 0 & C | EN, DE                     |
| Content-linked formatting | 0 & C | Markup, LATEX              |

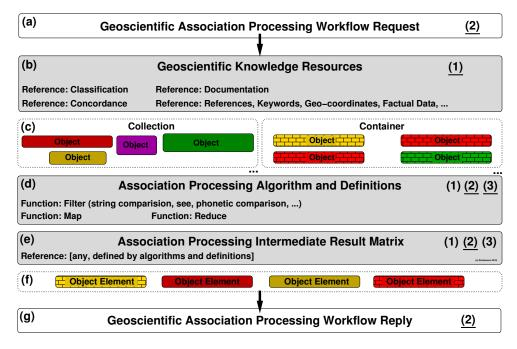


Figure 2. Geoscientific association processing workflow: Creation of intermediate result matrices from geoscientific resources and references (collections and containers) in reply to workflow requests (layers labelled with numbers, primary layers underlined, workflow steps labelled with lowercase letters).

 TABLE II. GEOSCIENTIFIC KNOWLEDGE RESOURCES' IMPLEMENTED

 EXTERNAL REFERENCES TYPES USED FOR PROCESSING (EXCERPT).

| References Types |   | Group and Implementation Example |
|------------------|---|----------------------------------|
| Tag              | Е | Text, tags                       |
| Index Entry      | E | Text, idx                        |
| Glossary Entry   | E | Text, glo                        |
| List Entry       | E | Text, lis                        |

The reference types are organised in three major groups: Object collections (O), object containers (C), and external or externally created references (E).

This case study primarily addresses geoscientific and archaeological resources. The resources were extended for using a multitude of references types of creating associations (Tables II and I). Therefore, the resources especially contain georeferences, UDC classifications for any object, including complex conceptual knowledge, geoclassification, concordances like Universal Classified Classification (UCC) [10], and Content Factors in order to describe the content. Many reference types are part of the objects. Nevertheless, in practice, the organisation of references is more uniform within containers.

The reference types shown provide a lot of information regarding content and context, which could otherwise not be deducted from the object data itself. In addition, all reference types may exist in multiple views, multiple languages, and multiple context – any of which can be added in instances created by manual, automatic, and hybrid means.

## V. CREATION OF ASSOCIATIONS AND PROCESSING MEANS

As far as the algorithms implemented in components carry essential information for processing and computation, e.g., for creating new results and output, they should be documented with the knowledge resources themselves. As associations can be created by arbitrary workflows, it is most important to know, which components can carry which facilities and how to exploit, e.g., in a multi-disciplinary context like geosciences and archaeology. Geocoordinates' data can be part of any knowledge objects, containers, container objects, and references (e.g., knowledge resources' references or Google Maps references). Conceptual knowledge data can be part of knowledge objects, containers and container objects, but it can also be contained in unstructured data, mostly used with automated processes with lower quality results. Associations can especially result from any constellation of content and context in object collections and containers, as well as from in-text references (e.g., comparisons, see), and external sources. Supporting methodologies and technologies, which were exploited for the creation and processing of associations are, e.g., string comparisons, transliterations, phonetics, statistics, metadata, Content Factor, object elements rhythm, and dynamical data. Associations were used for developing knowledge resources, optimising result matrices, e.g., within knowledge discovery workflows, creating concordances, creating references, improving knowledge objects and resources, gaining new knowledge. The combination allows various degrees of precision and fuzzyness as required for spanning multi-disciplinary and multi-lingual data. An optimisation can improve the quality of data, especially the quality of associations introduced for automated classification of unstructured data.

#### VI. EXPLOITATION OF COMPUTATION FACILITIES

Within the layers, there are three kinds of facilities, which are targets to be exploited by computation.




Figure 3. Geoscientific knowledge resources and objects: Selected knowledge resources' objects containing references for concordances and classifications in collections and containers. The excerpt illustrates a distinct handling of manually, hybrid, and automatically created data.

- (1) First block: Knowledge resources.
  - Purpose: Data.
  - Implementation: Editing components, versioning tools, and high end text editors are used together with automation tools and scripting. The knowledge resources themselves are based on fully portable structures and markup.
- (2) Second block: Services and interfaces.
  - Purpose: Workflows.
  - Implementation: Perl, Tcl, and C are used for an implementation.
- (3) Third block: Processing.
  - Purpose: Individual and parallelised processes and tasks as well as dynamical and interactive processes.
  - Implementation: Here, Portable Batch System (PBS), Torque, and Moab are used, formerly also IBM LoadLeveler and Condor. As far as required for a certain scenario also dynamical or interactive jobs can be executed.

The exploitation of computation facilities is mostly based on these three featured component groups and the described implementation. This realises the purposes of extracting data and information, utilising workflow scripts, and submitting dynamical and batch jobs.

# VII. GEOSCIENCES AND ARCHAEOLOGY CASE STUDY

The implementation has been done according to the described architecture and enabling the required association processing workflows based on the available components. Therefore, the major implementation tasks concentrated on the content related facilities, especially the geoscientific and archaeological knowledge resources, and the application components. The respective features were created in the knowledge resources' objects, which were under continuous development over the last decades in the LX knowledge resources. The application components have been extended and configured to work with the required application scenario. This includes the dynamical components from the Geo Exploration and Information (GEXI) project, e.g., the actmap components, based on Perl and Tcl scripting, C and Fortran.

The implementation for the case study was integrated with the the base for this case study, the long-term knowledge resources (LX Foundation Scientific Resources), which were developed and used over several decades, including geoscientific and archaeological objects and containers. A case study example based on the created resources is presented with the following workflow.

#### A. Volcano and Rhodos association discovery workflow

The workflow starts with the target to find possible associations and links between "Vesuvius" and "Rhodos".

- 1) Entry nodes: Vesuvius Rhodos (Rhodos/Rhodes etc.).
- 2) Criteria and definition set.
- 3) Filter association processing criteria.
- 4) Filter association processing.
- 5) Selection and generation of compute instructions.
- 6) Sorting.
- 7) Formatting.
- 8) Selection.
- 9) First level association both nodes.
- 10) Second level association.
- 11) Common object 1 and 2 (level 1).
- 12) Common object 11 and 22 (level 2).

Steps 2) to 5) of the workflow analyse and implement the criteria and definitions for the request and prepare the appropriate compute instructions. Steps 6) to 8) handle the sorting, formatting, and the selection of the intermediate result matrix. Steps 9) and 10) generate a first level association and after that a second level association. The concluding steps 11) and 12) generate the common objects for levels 1 and 2.

#### B. Resources and content

As an example, an object excerpt for one of the entry nodes is shown in Figure 4, which shows a referenced Vesuvius collection object containing factual and conceptual knowledge.

| 1  | Vesuvius | [Volcanology, Geology, Archaeology]:  |
|----|----------|---|
| 2  |          | (lat.) Mons Vesuvius.   |
| 3  |          | (ital.) Vesuvio.  |
| 4  |          | Volcano, Gulf of Naples, Italy.   |
| 5  |          | Complex volcano (compound volcano).   |
| 6  |          | Stratovolcano, large cone (Gran Cono).  |
| 7  |          | Volcano Type: Somma volcano,  |
| 8  |          | VNUM: 0101-02=,   |
| 9  |          | Summit Elevation: 1281\UD{m}  |
| 10 |          | Syn.: Vesaevus, Vesevus, Vesbius, Vesvius   |
| 11 |          | s. volcano, super volcano, compound volcano   |
| 12 |          | s. also Pompeji, Herculaneum, seismology  |
| 13 |          | compare La Soufrière, Mt. Scenery, Soufriere  |
| 14 |          | %%IML: UDC:[911.2+55]:[57+930.85]:[902]"63"(4+37+23+24)=12=14   |
| 15 |          | <pre>%%IML: GoogleMapsLocation: http://maps.google.de/maps?hl=de≷=de&amp;vpsrc<br/>=0&amp;ie=UTF8≪=40.821961,14.428868&amp;spn=0.018804,0.028238&amp;t=h&amp;z=15</pre> |

Figure 4. Workflow entry node: Knowledge resources collection object "Vesuvius" (LX resources, geoscientific collection, excerpt).

The object carries names and synonyms in different languages, dynamically usable geocoordinates, UDC classification and so on, including geoclassification (UDC:(37), Italia. Ancient Rome and Italy). The listing in Figure 5 shows an instance of a container entry excerpt from a volcanological features container.

| 1 | CONTAINER_OBJECT_EN_ITEM: Vesuvius       |
|---|--|
| 2 | CONTAINER_OBJECT_EN_PRINT: Vesuvius      |
| 3 | CONTAINER_OBJECT_EN_COUNTRY: Italy       |
| 4 | CONTAINER_OBJECT_EN_CONTINENT: Europe    |
| 5 | CONTAINER_OBJECT_XX_LATITUDE: 40.821N    |
| 6 | CONTAINER_OBJECT_XX_LONGITUDE: 14.426E   |
| 7 | CONTAINER_OBJECT_XX_HEIGHT_M: 1281       |
| 8 | CONTAINER_OBJECT_EN_TYPE: Complexvolcano |
| 9 | CONTAINER_OBJECT_XX_VNUM: 0101-02=       |
|   |  |

Figure 5. Processed instance of a simple knowledge resources container entry (LX resources, geoscientific container, excerpt).

The container component contains a large number of volcanic features and volcanoes, like Vesuvius, Thera, and Santorini. The excerpts have been processed with the appropriate  $lx_object_volcanology$  and  $lx_container_volcanology$  interfaces, selecting a number of items and for the container also items in English and German including a common formatting. The resources' access and processing can be done in any programming language, assuming that the interfaces are implemented. For example, combining scripting, filtering, and parallel programming can provide flexible approaches. The criteria and definitions are given by variables (Figure 6).

| 1 | MATRIXLX       |
|---|----------------|
| 2 | MATRIXRESLEV1  |
| 3 | MATRIXRESLEV11 |
| 4 | MATRIXRESLEV2  |
| 5 | MATRIXRESLEV22 |
| 1 |                |

Figure 6. Criteria and definitions: Variables (LX Resources, excerpt).

The resource levels instruct the routines to execute two levels, one primary plain discovery each and a secondary in-depth discovery considering the primary results. The filter, selection, and processing instructions are handled by generators. The internal sequence is shown in Figure 7.

| 1<br>2<br>3<br>4 | gen_matrix_pipe_level0_level1 "Vesuvius"<br>gen_pipe_reslevel1   \<br>gen_grep_formatrix   \<br>gen_grep_forstrip |
|------------------|---|
| 5                |   |
| 6                | gen_matrix_pipe_level0_level1 "Rhod.s"  |
| 7                | gen_pipe_reslevell1   \   |
| 8                | gen_grep_formatrix   \  |
| 9                | gen_grep_forstrip   |
| 10               |   |
| 11               | gen_matrix_pipe_level0_level2 "Kameiros"  |
| 12               | gen_matrix_pipe_level2_level22 "Pozzolan"   |
| 13               | gen_pipe_reslevel22   \   |
| 14               | gen_grep_formatrix   \  |
| 15               | gen_grep_forstrip   |
|                  |   |

Figure 7. Sequence of association routines for discovery workflow, dual-level (LX Resources, excerpt).

The sort, formatting, and selection are done with the function calls (forstrip). The "Vesuvius – Rhodos" association delivers "Kameiros", "Thera", "Santorini", and further intermediate result matrix elements from the secondary in-depth discovery.

## C. The Kameiros' material results

The case study integrates the geoscientific and archaeological collection and container context and English entries. Figure 8 shows an excerpt of a referenced Kameiros object entry with UDC classification, media, and citation references, including geoclassification (UDC:(38), Ancient Greece).

| 1<br>2<br>3 | Kameiros | [Archaeology, Geophysics, Remote Sensing, Seafaring]:<br>Greek city, Rhodos Island, Dodekanese, Greece.<br>Modern location name Kámiros, Greece. |
|-------------|----------|--|
| 4           |          |  |
| 5           |          | Object: Ancient architecture, stone, cement.   |
| 6           |          | Object-Keywords: water tank, cement, lower area  |
| 7           |          | Object-Type: Realia object.  |
| 8           |          | Object-Location: Kameiros, Rhodos, Greece.   |
| 10          |          | Object-FindDate: 2011-10-27<br>Object-Photo: Claus-Peter Rückemann   |
| 10          |          | %SRC: 2013 CPR   |
| 12          |          | %%IML: media: YES 20130922 {LXC:DETAIL} {UDC:(0.034)(38)770}   |
| 12          |          | LXDATASTORAGE:///img 1342.jpg  |
| 13          |          | %%IML: UDC-Object:[902+903.2]+691.54+720.32+(38)+(4)   |
| 14          |          |  |
| 15          |          | %%IML: cite: YES 19980000 {LXK: concrete; pozzolan; Kameiros; Rhodos;  |
|             |          | Rhodes; Greece; Archaeology; Geosciences} {UDC:} LXCITE://   |
|             |          | Koui:1998:Kamirian   |
| 16          |          | %%IML: cite: keyword: object: water storage tank   |
| 17          |          | %%IML: cite: keyword: material: concrete; Santorine earth mixed;   |
|             |          | natural cement; volcanic earth; lime   |
| 18          |          | %%IML: cite: keyword: location: Kameiros; Kamiros; Rhodos; Rhodes;   |
|             |          | Thera; Santorine; island of Yali; island of Nisyros  |
| 19          |          | •••  |
| 20          |          | <pre>%%IML: cite: YES 20120000 {LXK: cement; pozzolan; Kameiros; Rhodos;</pre>   |
|             |          | Rhodes; Greece; Archaeology; Geosciences} {UDC:} LXCITE://   |
| 21          |          | Snellings:2012:Cementitious  |
| 22          |          | <pre>%%IML: cite: YES 20110000 {LXK: concrete; pozzolan; Kameiros; Rhodos;</pre>   |
| 22          |          | Rhodes; Greece; Archaeology; Geosciences} {UDC:} LXCITE://   |
|             |          | Courland:2011:Concrete   |
| 23          |          | codifiand.zoff.concrete  |
| 24          |          | %%IML: cite: YES 20110000 {LXK: Archaeology; Geosciences; Vesuvius;  |
|             |          | Pompeji} {UDC:} LXCITE://Hartge:2009:Vesuvius  |
| 25          |          | vgl. Rhodos, Iálissos, Lindos, Akandia   |
| 1           |          |  |

Figure 8. Association result matrix element, object "Kameiros" (LX resources, archaeological collection, excerpt).

The association processing "Vesuvius – Rhodos" revealed the reference to Vesuvius / (via Kameiros-associated citations) Pozzuoli / pozzolan. The excerpt also delivers a number of associated references on ancient concrete technology [11], cementitious materials [12], history of concrete [13], and evolution of concrete [14]. Looking for secondary documentation on eruptions being associated with Pozzuoli, e.g., the 1631 eruption of Vesuvius, delivers bibliographic sources like [15], which provides a lot of unique context information from an original source. This means there are several associations linking Vesuvius with Rhodos and one link is a technology, based on material from geoscientific context, documented in

an archaeological site. The above sequence of association routines was used for the creation of a result matrix (routines implemented in lxgrep\_in\_depth). The listing in Figure 9 shows an excerpt of the result matrix for this case example.

| 1        | MATRIXentry{Vesuvius}  |
|----------|--|
| 2        | MATRIXentry(Vesuvius)<br>MATRIXcitekeywords{location: Vesuvius, Italy}                             |
|          |  |
| 3        | MATRIXindex {pozzolan}   |
| 4        | MATRIXindex{Campi Flegrei}   |
| 5        | MATRIXindex{Pozzolana}   |
| 6        | MATRIXindex {Pozzuoli}   |
| 7        | MATRIXindex {Puteoli}  |
| 8        | MATRIXkeywordcontext{keyword-Context: KYW :: 1634-1676 Polyhistor}                                 |
| 9        | MATRIXkeywordcontext {keyword-Context: KYW REF S. 62 :: Vesuvius; pyroklastischer                  |
|          | Strom; Aschewolke; Pozzuolo; Dreißigjähriger Krieg}  |
| 10       | MATRIXkeywordcontext {keyword-Context: TXT :: 1631/1632 16xx, terra motus,                         |
| .0       | fogelius}  |
| 11       | MATRIXkeywordcontext{keyword-Context: TXT :: Fogelius, Historici Pragmatici                        |
| 11       |  |
|          | universal, Terrae motus, Physica}  |
| 12       | MATRIXkeywordcontext{keyword-Context: TXT REF S. 175 :: Pozzuolo}                                  |
| 13       | MATRIXseealso{phlegra, Solfatara}  |
| 14       | MATRIXsynonym{Vesaevus, Vesevus, Vesbius, Vesvius}   |
| 15       |  |
| 16       | MATRIXentry {pozzolan}   |
| 17       | MATRIXindex{diatomaceous earth}  |
| 18       | MATRIXindex {Kameiros}   |
| 19       |  |
| 20       | MATRIXindex{Phlegraean Fields}   |
| 20       |  |
| 21       | MATRIXIndex{POZZOIANA}<br>MATRIXindex{pozzolanic material}   |
| 22       | MAIRIXINdex(pozzolanic material)<br>MATRIXindex(Pozzuoli)  |
|          |  |
| 24       | MATRIXindex {Puteoli}  |
| 25       | MATRIXindex{Rhodes}  |
| 26       | MATRIXindex{Vesuvius}  |
| 27       |  |
| 28       | MATRIXentry{Kameiros}  |
| 29       | MATRIXcitekeywords{material: concrete; Santorine earth mixed; natural cement;                      |
|          | volcanic earth; lime}  |
| 30       | MATRIXcitekeywords{material: pozzolan}   |
| 31       | MATRIXcitekeywords{material: stone called Santorini}   |
| 32       | MATRIXcitekeywords{object: water storage tank}   |
| 33       | MATRIXCitekeywords(object: water storage tank)<br>MATRIXcompare{Rhodos, Iálissos, Lindos, Akandia} |
| 33<br>34 | MAIRIXcompare{Rnodos, lalissos, Lindos, AKandia}<br>MATRIXindex{Pozzolana}                         |
|          |  |
| 35       | MATRIXindex (Pozzuoli)   |
| 36       | MATRIXindex {Puteoli}  |
| 37       | MATRIXindex{Vesuvius}  |
| 38       | MATRIXobjectkeywords{Object-Keywords: water cistern, top area}                                     |
| 39       |  |
| 40       | MATRIXobjectkeywords{Object-Keywords: water tank, cement, lower area}                              |
| 41       | MATRIXtextintext{Kámiros, Greece}  |
|          |  |
|          |  |

Figure 9. Intermediate result matrix output, groups (excerpt).

If we extend the discovery and integrate chronological and associated objects and locations from the resources then the result matrix also includes years with volcanic, geological, geophysical, and technological context. The listing in Figure 10 shows a representation of additional result matrix entries associated for this case when these attributes were integrated.

MATRIXtextintext[date: -300000 Vesuvius, volcanic activity, oldest deposits] MATRIXtextintext[date: -001800 Vesuvius, volcanic activity, Avellino eruption] MATRIXtextintext[date: -001680 Santorin, Aegean, volcanic eruption, Thera} MATRIXtextintext[date: -000700 Vesuvius, volcanic activity] MATRIXtextintext[date: -000227 Rhodos, seismic activity] 6 MATRIXtextintext{date: 000062 Vesuvius, seismic activity, earthquake, Pompeji destruction} MATRIXtextintext{date: 000079 Vesuvius, volcanic activity, explosive eruption MAIRALEXLINEEXL(date: 0000/9 vestuling, volcanic activity, ash cloud, tuff, Pompeji destruction, Herculaneum, Stablae) MATRIXtextintext(date: 000142 Rhodos, seismic activity) MATRIXtextintext(date: 000345 Rhodos, seismic activity) MATRIXtextintext(date: 000345 Rhodos, seismic activity) MATRIXtextintext(date: 000472 Vesuvius, volcanic activity) 10 000512 Vesuvius, volcanic activity 000515 Rhodos, seismic activity} 12 MATRIXtextintext{date: 13 14 15 MATRIXtextintext{date: MATRIXtextintext{location: Kameiros, island Rhodes, Greece; Kamiros, Greece; Rhodos; Rhodes} Knodes; knodes) MATRIXtextintext{location: Thera; Santorine; island Yali; island Nisyros} MATRIXtextintext{location: Vesuvius} MATRIXtextintext{location: Solfatara, Vesuvius} 16 17 18 MATRIXtextintext[location: Soliatala, VesuVisy] MATRIXtextintext[location: Pantheon, Rome} MATRIXtextintext[location: Caesarea Maritima] MATRIXtextintext[location: Hagia Sophia, Konstantinopel] 19 20 21 22 ... MATRIXtextintext{material: pozzolan} MATRIXtextintext(material: volcanic tuff} MATRIXtextintext{material: Opus caementitium} 23 24 25 26 MATRIXtextintext [material: pozzolanic activity] MATRIXtextintext[material: pozzolanic earths] MATRIXtextintext[material: pozzolanic material] 27 28 29 MATRIXtextintext{material: volcanic ashes} 30 MATRIXtextintext(material: diatomaceous earth)

Figure 10. Additional result matrix entries for intermediate result matrix associated with integrated resources (excerpt).

The result is a very rich matrix. With its elements, the matrix links different content and context from hundreds of objects and sources. The listing depicts the content of the result matrix in a readable formatting and excerpts some elements. The matrix also contains references to the source data within the knowledge resources and also refers to many other data, e.g., terms, names, locations, georeferences, bibliographic data, citations, classification, and media data.

# D. The Kameiros' media references results

The following photo data (Figure 11) from the media references for "Kameiros" was delivered by the result matrix.



Figure 11. Media photo objects associated with the knowledge object "Kameiros", referring to pozzolane and Vesuvius (LX resources, excerpt).

The photos have been taken in 2013 by the Knowledge in Motion (KiM) natural sciences and archaeology sections in the ancient city of Kameiros on Rhodos, Greece, during the GEXI Eastern Mediterranean research and studies campaign. Today, the location on the western coast of the island of Rhodes is named Kamíros.

The data shows the 'pozzolan' cement material, the water tank, and the water pipelines – the objects providing the missing link. These references from ancient Kameiros are also associated with Vesuvius volcano and refer to the later Roman adoption of comparable cement 'pozzolan' technology. Continuation of the case study [16] has conceived the documentation available and planning the additional research and development and the data to be collected and added to the knowledge resources.

#### VIII. EVALUATION

The structure and the aggregation of references increases the flexibility of possible workflows. Increasing the quality of data in the described type of long-term knowledge resources – by including references – can increase the quality of result matrices from discovery processes.

The examined case showed that a technology and material, which have not been explicitly documented in context of a knowledge resources object, can be associated with the context of different objects. Here, the Greek origin of the "pozzolan" technology was associated, which was named after the later use in Roman times.

Association processing can support discovery processes even when references are not explicitly available in text and documentation, and would therefore be unexpected or unknown. Association processing can use multi-level discovery in order to gain additional information, which is not visible from an otherwise isolated documentation.

The developed structures and methods can be widely beneficial for knowledge development and discovery as well as for creating implementations for advanced discovery components. The methodology allows to extend and exploit long-term multidisciplinary content documentation and discovery and gain new insights from otherwise not associated data.

# IX. CONCLUSION

This paper presented the research on advanced features for processing of associations and some major results from the resources side and from the case study on geosciences and archaeology. First, the research showed that structured knowledge resources can be successfully extended for allowing a multitude of integrated references types, e.g., geoclassification and media. Second, the implementation showed that new workflows, e.g., association workflows can be integrated very flexibly and efficiently.

The elements from associations contained in the result matrix are not procurable when using only plain methods like simple string search or plain discovery. Furthermore, the integration of methods, e.g., association, classification, and phonetic algorithms, allows any degree of precision and fuzziness. From the structural and knowledge point of view, the extended features are least invasive to the described type of knowledge resources and procedures.

From the geoscientific and archaeological side the factual results are most notable because the methodology integrates multi-disciplinary and multi-lingual knowledge beyond conventional means and shows a large number of associations, which cross multiple disciplines and languages. The flexibility of the knowledge processing benefits from the advanced organisation of the data, which enables various scalable computational means for implementing directed graphs to fuzzy links, for which High End Computing resources can be deployed. Future work will be focussed on further developing the multi-disciplinary knowledge resources and creating advanced methods for describing the content and context of objects. The new method should carry facilities for supporting long-term knowledge development and analysis as well as for enabling automation and high end computing.

#### ACKNOWLEDGEMENTS

We are grateful to all national and international partners in the GEXI cooperations for their support and contributions. Special thanks go to the "Knowledge in Motion" (KiM) longterm project, DIMF, and to its scientific members, for prolific discussion, inspiration, and practical case studies, especially to Dr. Friedrich Hülsmann, Gottfried Wilhelm Leibniz Bibliothek (GWLB) Hannover, to Dipl.-Biol. Birgit Gersbeck-Schierholz, Leibniz Universität Hannover, and to Dipl.-Ing. Martin Hofmeister, Hannover, for practical multi-disciplinary case studies and the analysis of advanced concepts. We are grateful to the KiM long-term project and its members from the Unabhängiges Deutsches Institut für Multi-disziplinäre Forschung (DIMF) for the contributions to the research on the development and application of classifications and for funding the respective research campaigns.

#### REFERENCES

- [1] C.-P. Rückemann, "Integrated Computational and Conceptual Solutions for Complex Environmental Information Management," in The Fifth Symposium on Advanced Computation and Information in Natural and Applied Sciences, Proceedings of The 13th International Conference of Numerical Analysis and Applied Mathematics (ICNAAM), September 23–29, 2015, Rhodes, Greece, Proceedings of the American Institute of Physics (AIP). AIP Press, 2016, ISSN: 0094-243X, (in press).
- [2] "Multilingual Universal Decimal Classification Summary," 2012, UDC Consortium, 2012, Web resource, v. 1.1. The Hague: UDC Consortium (UDCC Publication No. 088), URL: http://www.udcc.org/udcsummary/ php/index.php [accessed: 2016-01-10].
- [3] "Tcl Developer Site," 2016, URL: http://dev.scriptics.com/ [accessed: 2016-01-10].
- [4] "ISO 14000 Environmental management," 2016, URL: http://www. iso.org/iso/iso14000 [accessed: 2016-01-10].
- [5] C.-P. Rückemann, "Enabling Dynamical Use of Integrated Systems and Scientific Supercomputing Resources for Archaeological Information Systems," in Proceedings INFOCOMP 2012, Oct. 21–26, 2012, Venice, Italy, 2012, pp. 36–41, ISBN: 978-1-61208-226-4.
- [6] "LX-Project," 2016, URL: http://www.user.uni-hannover.de/cpr/x/ rprojs/en/#LX (Information) [accessed: 2016-01-10].
- [7] D. T. Meridou, U. Inden, C.-P. Rückemann, C. Z. Patrikakis, D.-T. I. Kaklamani, and I. S. Venieris, "Ontology-based, Multi-agent Support of Production Management," in The Fifth Symposium on Advanced Computation and Information in Natural and Applied Sciences, Proceedings of The 13th International Conference of Numerical Analysis and Applied Mathematics (ICNAAM), September 23–29, 2015, Rhodes, Greece, Proceedings of the American Institute of Physics (AIP). AIP Press, 2016, ISSN: 0094-243X, (in press).
- [8] "UDC Online," 2016, URL: http://www.udc-hub.com/ [accessed: 2016-01-10].
- [9] C.-P. Rückemann, "From Multi-disciplinary Knowledge Objects to Universal Knowledge Dimensions: Creating Computational Views," International Journal On Advances in Intelligent Systems, vol. 7, no. 3&4, 2014, pp. 385–401, ISSN: 1942-2679.
- [10] C.-P. Rückemann, "Creation of Objects and Concordances for Knowledge Processing and Advanced Computing," in Proceedings of The Fifth International Conference on Advanced Communications and Computation (INFOCOMP 2015), June 21–26, 2015, Brussels, Belgium. XPS Press, 2015, pp. 91–98, ISSN: 2308-3484, ISBN-13: 978-1-61208-416-9.
- [11] M. Koui and C. Ftikos, "The ancient Kamirian water storage tank: A proof of concrete technology and durability for three millenniums," Materials and Structures, Nov. 1998, Vol. 31, Issue 9, 623–627, DOI: 10.1007/BF02480613, ISSN: 1359-5997 (print), ISSN: 1871-6873 (online), Kluwer Academic Publishers.
- [12] R. Snellings, G. Mertens, and J. Elsen, "Supplementary Cementitious Materials," Reviews in Mineralogy & Geochemistry, vol. 74, 2012, pp. 211–278, ISSN: 1529-6466, DOI: 10.2138/rmg.2012.74.6.
- [13] R. Courland, Concrete Planet: The Strange and Fascinating Story of the World's Most Common Man-Made Material. Prometheus Books, 2011, ISBN: 978-1-61614-482-1, 396 p.
- [14] A. A. Camões and R. M. Ferreira, "Technological evolution of concrete: from ancient times to ultra high-performance concrete," Structures and Architecture, 2010, pp. 1571–1578, ISBN: 978-0-415-49249-2.
- [15] R. Hartge, Vesuvius, ..., An Eye Witness Report of the Vesuvius Eruption 1631/1632 (in German: Vesuvius, Kulturgeschichtliche Betrachtungen zu den vulkanischen Kräften und Der aufgeschobene Weltuntergang? Ein Augenzeugenbericht vom Vesuv-Ausbruch 1631/1632). Verlag Die Blaue Eule, Essen, 2009, ISBN: 978-3-89924-233-1, 292 p.
- [16] C.-P. Rückemann and B. Gersbeck-Schierholz, "Ancient Water Systems and Ageless Knowledge and Technologies," KiM Sky Summit, Knowledge in Motion, September 19, 2013, Sky Summit Meeting, "Unabhängiges Deutsches Institut für Multi-disziplinäre Forschung (DIMF)", Rhodos, Greece, 2013.